

Please be advised work has now commenced on the Flinders Highway upgrade and there are expected to be disruptions to local traffic with road closures likely to take effect from May 25.

The project is valued at \$2,000,000 and is co-funded by the State Government's Local Government Infrastructure Partnership Grant Program and the District Council of Lower Eyre Peninsula.

Mayor Quigley said, "The Flinders Highway upgrade has been a priority for Council for some time and we are delighted to be able to complete this next stage."

Council wishes to thank all residents for their patience during the construction works and apologises for any inconvenience caused. Should you require any further information regarding this closure or have any enquiries relating to the project, please call 8676 0400.

The project comprises of two stages, namely: -

1. Flinders Highway - East of the Pound Lane/Chapman Road intersection up to 100m west of the Cockatoo Road intersection

This stage of works closes Flinders Highway for approximately 12 weeks effective from 25th May. Information outlining the detours during this phase is attached to this correspondence for your reference.

Closing Flinders Highway during this phase of work ensures costs are minimised and delays in traffic are minimal.

2. Realignment of the Pound Lane/Chapman Road intersection and continues west on Flinders Highway to 220m west of the Wine Shanty Road intersection and includes the realignment of the Wine Shanty Road Intersection

This stage of work will commence following the completion of Stage 1 under traffic control (traffic lights) for approximately 10 weeks.

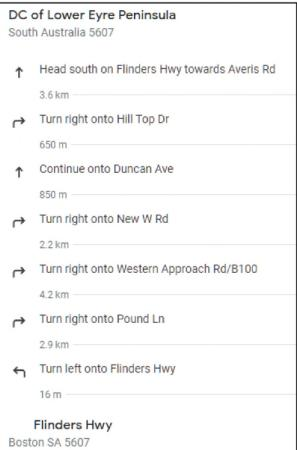
Both stages of the project are expected to be completed within 22 weeks.

This Flinders Highway project upgrade will result in an improved road surface and the realignment of three main intersections that will increase road safety and enjoyment for all users.

Further Enquiries:

mail@dclep.sa.gov.au

Cockatoo Dr to Pound Ln



Pound Ln to Cockatoo Dr

Hawson

South Australia 5607

↑ Head south on Pound Ln towards Western Approach Rd/B100

2.9 km

- ← Turn left onto Western Approach Rd/B100 4.1 km
- ← Turn left onto New W Rd

2.3 km

- Turn left onto Duncan Ave ŕ 850 m
- Continue onto Hill Top Dr **↑** 650 m

Turn left onto Flinders Hwy ÷

→ Turn right onto Cockatoo Rd

30 m

3.6 km

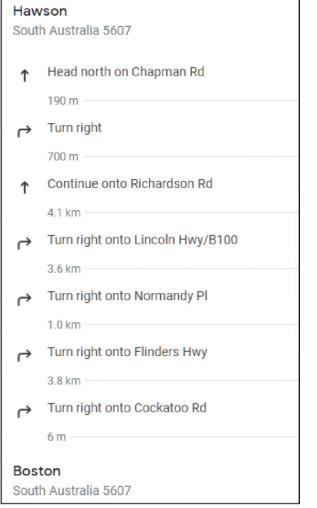
Cockatoo Rd Boston SA 5607

Flinders Highway Upgrade- Road Detour

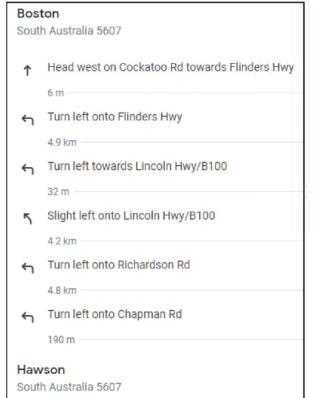
Via New West Road



Chapman Rd to Cockatoo Dr



Cockatoo Dr to Chapman Rd



Flinders Highway Upgrade- Road Detour

Via Lincoln Highway

